
CONSERVATION AREA PENARTH



APPRAISAL AND MANAGEMENT PLAN

DIRECTORATE OF ENVIRONMENTAL AND ECONOMIC REGENERATION



Penarth Conservation Area Appraisal and Management Plan

July 2011

This document is the adopted Penarth Conservation Area Appraisal and Management Plan, and is a publicly agreed statement on the character and appearance of the Conservation Area and of a publicly agreed set of policies and actions intended to preserve and enhance special qualities of the Conservation Area.

Following a period of public consultation from 9th May 2011 to 17th June 2011 this document will be submitted on 20th July 2011 to the Vale of Glamorgan Council's Cabinet meeting with a recommendation that the document is adopted as Supplementary Planning Guidance to the Vale of Glamorgan Unitary Development Plan. The Appraisal/Management Plan will also inform the preparation of the emergent Local Development Plan.

All maps are © Crown Copyright. All rights reserved. The Vale of Glamorgan Council Licence No. 100023424 2011



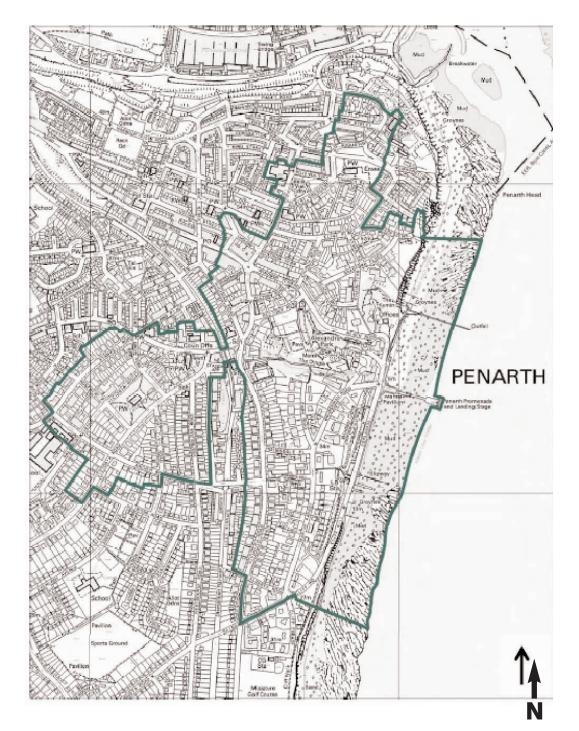
The Vale of Glamorgan © 2011

Contents

Preface	3
Introduction and Background	
Introduction	4
The Effects of Designation	5
Process of Preparation of the Appraisal	6
Planning Policy Framework	7
Summary of Special Interest	8
Location and Setting	9
Historic Development and Archaeology	12
Analysis	
Spatial Analysis	15
Character Analysis	18
Problems, Pressures and Capacity for Change	30
Summary of Issues	31
The Management Plan	32
Appendices	
1. Criteria for the Selection of Positive Buildings	42
2. Audit of Historic Assets	43
3. Schedule of Properties for Exclusion	46
4. References and Useful Information	47
5. Penarth Article 4(2) Direction	49
6. Townscape Appraisal Maps	53

Plan 1: Penarth Conservation Area Plan of existing Boundary (not to sea

Plan of existing Boundary (not to scale)



Preface

The Penarth Conservation Area is the largest and one of the most varied within the Vale of Glamorgan. It includes part of the town centre; Victorian villas and terraced housing; formal parks and important urban spaces; the seafront promenade and pier

In 1994, the former Vale of Glamorgan Borough Council prepared an Appraisal for the conservation area which was adopted in 1996. This document made a number of recommendations including the de designation of parts of the conservation area and the introduction of an Article 4(2) Direction. The effect of the Direction was to introduce stronger planning control over small alterations (e.g. windows/doors) to houses.

In the intervening years, a favourable economy has lead to dramatic increases in land and property values. This has been reflected in substantial levels of investment in the repair and upgrading of historic buildings. In some areas, there has also been pressure for the conversion of larger buildings to flats and for redevelopment of whole sites, which in turn has not always reflected well on the historic environment of the town.

Given the evidence for such change, it is considered to be good practice to periodically review the performance of the conservation area. In the case of Penarth (which was subject to the first Appraisal undertaken in the Vale of Glamorgan, and one of the first in Wales), this is now well overdue and comes at the end of a two year process which has involved all of the thirty nine conservation areas in the Council's area.

This document is designed to focus on issues which are arising in the management of the conservation area and to encourage constructive dialogue concerning a range of contemporary issues. These include, the:

- design and quality of new development
- appropriate repair of historic buildings and boundary walls
- neglect of key sites
- performance of the Article 4 Direction
- need for enhancement of streets and public spaces

Introduction and Background

- Introduction
- The Effects of Designation
- Process and Preparation of the Appraisal
- Planning Policy Framework
- Summary of Special Interest
- Location and Setting
- Historic Development and Archaeology

THE

WASHINGTON

ZGHOZ

GAL

Introduction

The Penarth Conservation Area was designated in August 1971 by the former Glamorgan County Council in recognition of the special architectural and historic interest of the town. The boundaries were amended in March 1978 by the former Vale of Glamorgan Borough Council and again in 1997 by the Vale of Glamorgan Council. The 1971, 1976 and 1997 boundaries are all shown at Appendix 4.

Having designated the Conservation Area, the local authority has a statutory duty to ensure that the character of the area be preserved or enhanced. It is therefore necessary to define and analyse those qualities that contribute to, or detract from, the special interest of the area, and to assess how they combine to justify the area's special designation as a Conservation Area.

The Council prepared an Appraisal in 1994 which was adopted in 1996 and has served usefully as a planning tool in the intervening period. However, the existing document is now considered to be out of date and does not reflect current good practice in terms of Conservation Area management.

The Penarth Conservation Area Appraisal and Management Plan builds upon policy set out by the Welsh Government in Planning Policy Wales (2011) and Circular 61/96, and local policy included in the Vale of Glamorgan Adopted Unitary Development Plan (1996 – 2011). This document provides a firm basis on which applications for development within, and close to the Penarth Conservation Area can be assessed.

The document is divided into two parts, Part 1 (The Conservation Area Appraisal) and Part 2 (The Conservation Area Management Plan).

The Appraisal records and analyses the various features that give the Penarth Conservation Area its special architectural and historic interest. These features are noted, described, and marked on the Conservation Area Appraisal Map along with written commentary on how they contribute to the special interest of the conservation area. There is a presumption that all of these features should be "preserved or enhanced", as required by the legislation.

The Management Plan is based upon the negative factors and summary of issues identified in Part 1 and sets out proposals and policies which can enhance the character and appearance of the Penarth Conservation Area. The recommendations include proposals for enhancement and policies for the avoidance of harmful change.

The Management Plan is written in the awareness that in managing the Vale's conservation areas the Council's resources are limited and therefore need to be prioritised. Financial constraints on the Council mean that proposals for which it is responsible may take longer than is desirable to implement. However, the Council will continue to encourage improvements to the Conservation Area in co-operation with property owners, groups and local businesses.

The document is intended for use by planning officers, developers and landowners to ensure that the special character is not eroded, but rather preserved and enhanced through development activity. While the descriptions go into some detail, a reader should not assume that the omission of any building, feature or space from this appraisal means that it is not of interest; if in doubt, please contact the Vale of Glamorgan Council - contact details can be found at the end of this document.

The survey work for this appraisal was undertaken between April and June 2010. To be concise and readable, the appraisal does not record all features of interest.

The Effects of Designation

This Appraisal/Management Plan has been prepared in compliance with Section 69(2) of the Planning (Listed Buildings and Conservation) Areas Act, 1990. The consequences of designation are summarised as follows:

- the Council has a general duty to ensure the preservation and enhancement of the Penarth Conservation Area in the determination of planning applications;
- six weeks notice needs to be given to the Council before works are carried out to certain trees not subject to tree preservation orders (those over 7.5cm in diameter measured 1.5 metres above the ground);
- conservation area consent is needed for the demolition of any unlisted building in the conservation area (subject to certain exemptions in terms of size some very minor buildings may be excluded from this provision);
- the details as to the limits regarding the works (such as extensions) which may be carried out without the benefit of planning permission are stricter;
- extra publicity is given to planning applications.

In practice, a principal involvement of the Council in the management of the conservation area is through its duty to advise on, consider and respond to planning applications for new development. These are normally subject to closer scrutiny from a design perspective and may as a result often require a greater level of explanatory information and presentation. Dependent upon size of a proposal, an application may also be referred to the Council's Conservation Area Advisory Group, an independent forum which makes recommendations to the Council's Planning Committee regarding a number of issues regarding the management of conservation areas in the Vale of Glamorgan

The Council also makes an important contribution to the appearance of the conservation area in:

- the management of the public estate (e.g. parks, open spaces and its own buildings);
- fulfilling its statutory obligations as highway authority (e.g. in the maintenance of highways, traffic management, verges, ditches, drains, hedges and in the provision of street furniture, signs and lighting);
- As a service provider (e.g. education).

Process of Preparation of the Appraisal

Involving the community (and thereby raising public awareness) has been an integral part of the Appraisal process. This has been beneficial in two respects. Firstly, it has allowed the local community to provide important commentary on both the existing situation and its aspirations for the conservation area. In addition, it has raised awareness of the conservation area status of Penarth, and the implications for those living within its boundaries

The Conservation and Design Team met initially with the Town Council in March 2010 to outline the objectives of the review and to outline the main issues that are affecting the Conservation Area. In addition, the Council has undertaken consultation with the Penarth Society.

Following these meetings a leaflet summarising the purpose of the Conservation Area Appraisal and Management Plan was prepared and a short questionnaire was distributed to all properties. More than a thousand questionnaires were posted to properties within and adjoining the conservation area as part of an initial consultation period which lasted 3 weeks. The results of the questionnaire were considered in the preparation of this draft Appraisal.

A summary of issues raised through the consultation process is described below:

- The general high quality of buildings in the area and the arrangement of different architectural styles;
- The important contribution made by trees;
- The poor quality of some modern development;
- Inappropriate alteration and repair to unlisted historic buildings (e.g. terraces);
- The apparent 'neglect' of some buildings;
- The impact of traffic and car parking on the centre of Penarth..

Planning Policy Framework

National Advice

Conservation areas are designated under the provisions of Section 69 of the Planning (Listed Buildings and Conservation Areas) Act, 1990. A Conservation Area is defined as "an area of special architectural or historic interest the character or appearance of which it is desirable to preserve or enhance". It is the quality and interest of an area, rather than that of individual buildings, which is the prime consideration in identifying a conservation area.

Section 72 of the same Act specifies that, in making a decision on an application for development in a conservation area, special attention shall be paid to the desirability of preserving or enhancing the character or appearance of that area.

This document should be read in conjunction with national planning policy guidance ¹. This provides advice on the designation of Conservation Areas, and the importance of assessing the special interest of each one in an appropriate manner.

Development Plan

The Vale of Glamorgan's Unitary Development Plan (UDP) was adopted in April, 2005. The Plan sets out the Council's aspirations for protecting and enhancing the historic environment and states how applications affecting Conservation Areas will be assessed.

The policies relating directly to the management of Conservation Areas are:

- ENV 17 (Protection of Built and Historic Environment)
- ENV 20 (Development in Conservation Areas)
- ENV 21 (Demolition in Conservation Areas)
- ENV 22 (Advertisements in Conservation Areas)
- ENV 23 (Shopfront Design in Conservation Areas)

Additionally, Policy ENV 24 (Conservation and Enhancement of Open Space) and Policy ENV 27 (Design of New Developments) are important in the assessment of planning applications relating to conservation areas

These policies will be strengthened by this Appraisal, which will offer greater detail regarding those elements that give the area its distinctiveness

It should be noted that the designation of a Conservation Area is not intended to prevent change. It is, however, important that new development in or adjacent to the Conservation Area either preserves or enhances the quality of the area. For this reason, strict controls exist over applications for new development.

Local Development Plan

The Vale of Glamorgan Council has started work on producing its Local Development Plan (LDP), which will set out how land within the Vale is used between 2011 and 2026. This includes the historic built environment and conservation areas. Up-to-date information on the progress of the Council's LDP can be found at **www.valeofglamorgan.gov.uk.**

Summary of Special Interest

Although not exhaustive, the defining characteristics of the conservation area that reinforce the designation can be summarised as follows:

- Town which established rapidly following the opening of a tidal harbour on the River Ely in 1855, and a dock (completed in 1865) based upon the export of coal; this lead to an initial development of a range of Victorian housing, and associated commercial development;
- Latterly, growth of suburban housing and resort in response to the development of a rail link from Cardiff in 1887, and the establishment of public facilities;
- Outstanding landscape setting overlooking the Bristol Channel, with prominent headland overlooking Cardiff Bay and the mouths of the Rivers Ely and Taff;
- Seafront setting, with beach and esplanade backed by parks and gardens;
- The architectural and historic interest of the individual buildings in the town centre, several of which are listed;
- Formal, enclosed squares at All Saints and Belle Vue; long tree lined roads bordered by walls, piers and gates enclosing front gardens and forecourts, with associated housing behind;
- Diverse range of Victorian housing exemplifying the social hierarchy of the Victorian town, including fine detached/semi detached villas and terraces;;
- Consistency of architectural framework in the relationship and composition of buildings, with strong identity given by the use of local materials (stone and brick);
- The predominance of St Augustine's Church and churchyard, set in spacious grounds in a eminent position above the town;
- Prominent public buildings including church, chapels, library, pier and yacht club which testify to the attractiveness and success of the town, together with the ambitions of a single landowner/developer (the Windsor Estate).

Location and Setting

Location and Context

Penarth is situated immediately south west of the city of Cardiff and lying on the north shore of the Severn Estuary. It is the second largest town in the Vale of Glamorgan, next only to the administrative centre of Barry.

The town of Penarth has expanded rapidly beyond the Victorian town upon which the Conservation Area is focused and modern housing lies beyond it on the southern and western boundaries of the conservation area.

General Character and Plan Form

The Penarth Conservation Area embraces Victorian and Edwardian architecture dating from the period of the town's dramatic growth between 1865 and 1910. A feature of the conservation area is its size, diversity in land use and layout, although domestic architecture predominates.

The following provides a broad description of the principal elements in the layout of the conservation area:

Marine Parade and Esplanade: this area of Penarth is characterised by its close relationship with the coastline and includes the seafront and notable parks and gardens associated with the development of the town at the end of the 19th century as a residential suburb and resort. Marine Parade, Bridgeman Road and to a lesser degree Park Road contain the very best of large detached and semi detached villas constructed to exploit the sea views and. These form some of the most prestigious historic houses in the town.

Beach Road follows the line of a historic route which follows contours down to the beach; otherwise Victorian roads are aligned north-south to follow the head of the cliff.

Victoria Square and All Saints: Victoria Square provides the most impressive formal layout within Penarth and is surrounded by appropriately scaled three and four storey detached and semi detached houses. The residential streets of Cwrt-y-Vil Road, Westbourne Road and Plymouth Road form long, straight, tree lined avenues with a predominance of semi detached villas. They lie to the south east of the Square and follow the north-south axis established by the lower density housing to the east and coastline.

Stanwell Road forms the north-eastern and northern boundary of 'All Saints'. Together with Victoria Road and Westbourne Road, these form the principal trafficked routes which converge before the railway bridge in the area of Royal Buildings.

The railway line runs from north to south. Although now redundant beyond the station, it forms a barrier between the western areas around Victoria Square and the remainder of the conservation area.

Town Centre: Stanwell Road, Windsor Road, Windsor Terrace and Albert Road converge at the main roundabout which reflects a planned attempt at the end of the last century to establish the junction as the commercial heart of the developing town. The town centre is characterised by the principal commercial frontages along Windsor Road, Stanwell Road and in Lower Glebe Street. Bradenham Place and Herbert Terrace exemplify terraces of mixed commercial and residential use. Windsor Terrace and Hickman Road are exclusively residential in character; long terraces of housing along the former provide an important approach to the Town Centre from the Esplanade.

Clive Place and Environs: this is an area of noticeably random character and layout. It contains the large and early developed mid-victorian villas which overlook Beach Road and Alexandra Park. The Kymin is a detached house of the same, mid-victorian period which lies in its own grounds. To the north, levels rise towards Uppercliff and the Garth. As in Marine Parade and Bridgeman Road, the sites of some, once prestigious villas have been redeveloped to provide recent housing in the form of flats and terraced housing.

Belle Vue and Saint Augustines: a triangular, formal gardens, Bell Vue (a former quarry) is enclosed by housing on its northern and southern sides. To the west, Belle Vue (a former Council office), Albert Road Primary School and the Parish Hall provide a frontage of public buildings, although Belle Vue has been rescued from disrepair by recent conversion to flats. In the north eastern corner of the Square, Saint Augustines Church is sited on the highest point of Penarth Head. The east-west axis of the headland forms an important transition in the character of the conservation area and its setting, as to the north development is sited on steep slopes which overlook Cardiff Bay.

To the south of the church, Church Avenue, a pedestrianised avenue, lies on the axis of the tower. The axis is continued to along Church Road and is terminated with its junction with Windsor Terrace. The 'Old Rectory' lies at the south western end.

Landscape Setting

The character of the historic town is strongly influenced by its landscape setting and topography. The following are key elements:

- the lake formed by the Cardiff Bay barrage;
- Penarth Headland and the North Cliff;
- the Bristol Channel and beach;
- the cliff edge which lies above the Esplanade;
- to the west of the cliff, a relatively flat plateau;
- further ascending levels at the southern end of the Esplanade on Cliff Hill.

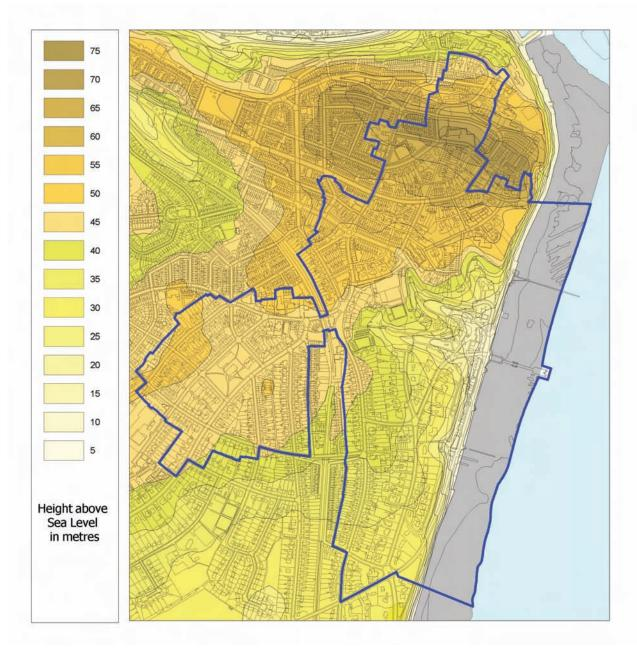
Penarth Headland is the dominant topographical feature and forms the highest point above Cardiff Bay. On the eastern side of the headland, steep cliffs fall dramatically toward the sea shore. To the north of the headland, the land falls steeply toward Penarth Haven; on the southern and western slopes, levels fall more evenly.

In the development of Penarth, land along the coastal edge was retained as parkland. Alexandra Park and Windsor Gardens are of particular note in the landscape context of the town. Alexandra Park is laid out between two wooded dingles which drop to the beach. Windsor Gardens by contrast is a linear, narrow park which traverses the cliff top and provides exceptional views over the channel.

The relatively flat plateau which lies to the west of the coastal edge allowed the Victorian settlement to be laid out in a grid with long, straight roads such as Plymouth Road Westbourne Road.

Plan 2: Penarth Conservation Area

Height above Sea Level (not to scale)



St Augustine's church dominates the town from the highest point on the headland, around which the early town developed. Later, suburban housing was developed on the flat plateaux to the south.

Historic Development and Archaeology The Origins and Historic Development of the Area

The early development of Penarth is related to its establishment as a small Norman settlement under the influence of the Augustinian monastic foundation and Church of Saint Augustine's.

The town's present day character is associated with the following key factors:

- the extension of the railway and development of Penarth Dock in response to demand for the export of coal from the South Wales Coalfield. This led to associated housing development for workers on land overlooking the Docks. The dock opened in 1865;
- the wider residential expansion of the town in response to its attractive coastal setting, initial demand from sea captains, coal magnates and later suburban expansion;
- the development of the town as a summer holiday resort and centre for excursions involving the development of the pier, esplanade, hotels, Alexandra Park and Windsor Gardens. The Esplanade was laid out in the 1880's.

The influence and commitment of the Windsor family, who owned a majority of the land in the vicinity of the developing town, was instrumental in the success of the town in the period between 1860 and 1900. The conservation area is exclusively late-Victorian in character.

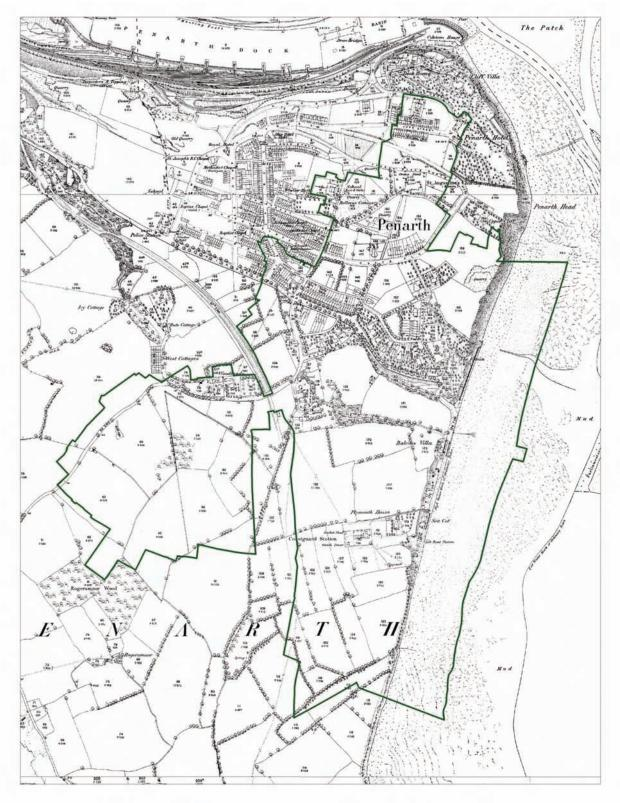
The decline of the traditional industries of South Wales resulted in the decline and closure of the coal exporting docks, including Penarth in 1963. This has not been reflected in a general decline in the town as a whole. The resort nature of the town coupled with its proximity to a major source of employment in Cardiff has meant that Penarth has survived as a residential community.

The continued prosperity of Penarth is now illustrated by the conversion of the Dock area into a prestigious marina with residential development, undertaken as part of the early regeneration of Cardiff Bay.

More comprehensive histories of Penarth have been published elsewhere and the references at Appendix 3 are a good place to find these.

Plan 3: Penarth Conservation Area

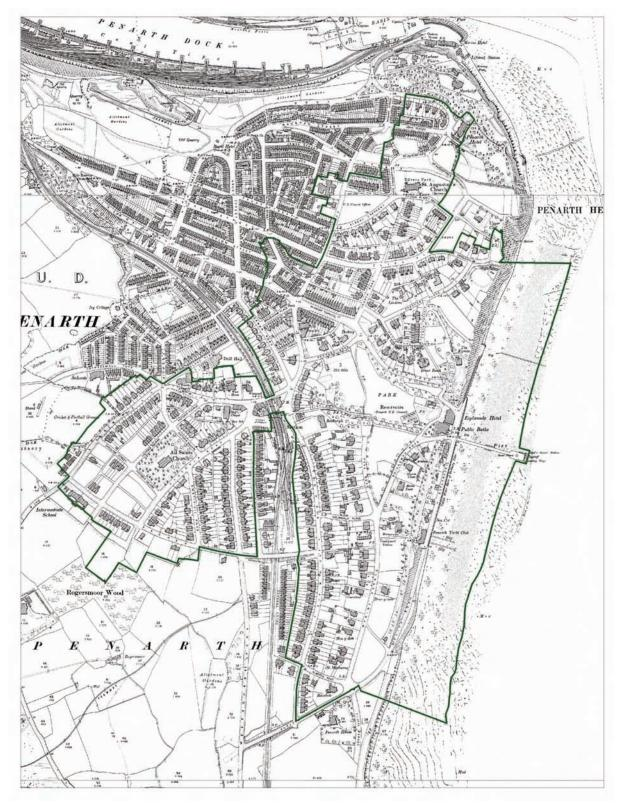
Plan of Penarth circa 1877



Buildings were concentrated in close proximity to the dock in the early development of Penarth

Plan 4: Penarth Conservation Area

Plan of Penarth circa 1900



By this time much of the historic town had been laid out. The difference in density between the dock workers houses in the north, and the larger houses in the south is clear.

Analysis

- Spatial Analysis
- Key Designed Landscapes
- Character Analysis
- Identification of 'Character Zone'

(4i i

(13) (13) (13) (13) (13) (13)

1

13423

and the stand of the stand of the stand

- Problems, Pressures and Capacity for Change
- Summary of Issues

Spatial Analysis

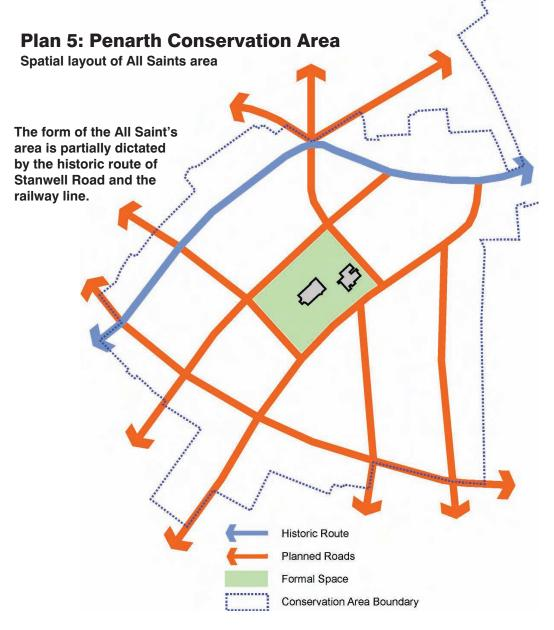
Character of Spaces

Spatial analysis, is concerned with how buildings relate to each other and the space created between and around those buildings. It also examines how views are created and how they may change as the space is passed through.

There are marked differences between the character of the conservation area to the north of the town centre in Windsor Road, and those to the south. To the north, streets are more diverse and random in layout with a greater occurrence of smaller, terraced house types. The overall layout is influenced by the topography of the headland, and its earlier, more random development.

To the south, speculative late Victorian/early Edwardian housing was constructed progressively along long, tree lined 'avenues' as exemplified in Plymouth, Westbourne and Cwrt-y-Vil Roads where semi-detached houses predominate. Victoria Square is a good example of a formal, enclosed space.

The town centre intervenes between these two areas. It is of note that commercial development remains continuous in terms of layout and form with adjacent residential streets. This is a factor of significance in the spatial character of the town



The importance of buildings such as the listed St. Augustine's Church and All Saints Church is further emphasised by their juxtaposition with domestic architecture. Glimpses of churches and other more public buildings within the domestic architectural context adds to the special interest and character of the conservation area.

The uniform nature of domestic streetscape is one of the most striking features. Terraced and semi-detached houses predominate. The location of similar types of house in specific streets and areas according to size, style and accommodation expresses a spatial and social hierarchy of the Victorian town, as well as the perceived status of individual streets.

An important factor in determining spatial character is the relationship of the siting of houses to the road. Houses occupy continuous frontages and building lines with no forward projection to the facade other than occasional bay or porch. The front boundary wall, gate piers and separating walls are often designed to contribute to the facade of the house.

Front gardens and forecourts make an important contribution to the ambience of the area. Plot boundaries, traditionally low brick or limestone walls, further enhance the local sense of enclosure; the planting of front gardens and the regular spacing of street trees enhances the leafy nature of the area.

The most expensive, detached houses are located close to the coast within large plots and were designed to command extensive views over the sea. These include buildings in Marine Parade, Bridgeman Road, Park Road, and areas to the north in Beach Road and Bradford Place. These areas are characterised by greater spaciousness. Detached and semi-detached villas lie in extensive gardens with set back frontages enclosed in high boundary walling with highly detailed piers, gates and railings. Views of these are possible between buildings and their form is often silhouetted against the sky.

The Esplanade is an example of early intervention in the area. Cliff Hill was cut of the cliff in the late 19th century and the rock removed was used to create the Esplanade. Later, the pier was constructed in its present location but this is not the original structure. This space allows excellent views over the Bristol Channel to Flat Holm, Steep Holm and the English coast beyond.

Key Designed Landscapes

Windsor Gardens and Italian Gardens

These comprise public parks which have an important visual relationship with the coastline. Windsor Gardens is situated on the cliff overlooking the Esplanade, and is attractively landscaped and grassed, with a bandstand creating a focal point. Extensive, spectacular views of the pier and Bristol Channel are experienced from these gardens. They are linked via a steep flight of steps down to the Shelter and the small, formal Italian Gardens. These provide a sheltered intimate green space.



Alexandra Park

Perhaps the most important and impressive open space in Penarth is Alexandra Park. It is characterised by a network of pathways that intersect in extensive landscaped gardens. These exploit the changing levels, and are bordered by dense groups of oak, ash, sycamore and pine trees. An important focal point is the gazebo and aviary. The war memorial is a Grade II listed structure, designed by Sir W. Goscombe John. Panoramic views of the coastline can be experienced from this point.



Belle Vue Gardens

Belle Vue Gardens comprises a formal, triangular park. It was opened in 1914 and provides a very important landscape feature, with mature trees and grassed lawns. The park has retained much of its Victorian character, such as the cast iron railings, gates and posts which bound the edge of the park.

In addition to the above parks and gardens the most important open spaces are considered to be:

- Victoria Square surrounding All Saints Church;
- The Esplanade and beach;
- Churchyard to St Augustine's;
- The 'Garth';
- The Kymin Gardens.

Character Analysis Activity and Prevailing Uses

Penarth remains a dynamic and attractive small town which retains a distinct identity, predominantly as a residential area within the regional context of Cardiff. Within the conservation area, residential uses predominate.

In recent years there has been much debate concerning the function and success of Penarth town centre uses, in particular retail, in the light of competitive pressure from other areas, in particular out-of-town locations. However, the town centre retains a good range of small to medium sized retail outlets, mixed uses and commercial/professional activities. Vacancy of retail units appears low. Those parts of the centre that lie within the conservation area contribute much in original form and scale to the historic environment of the town and there is strong continuity of plan with the adjacent housing areas.

The sea front location of the town and its fine parks and gardens are key factors in sustaining the conservation area's attractiveness both for local residents and for attracting day visitors. The Esplanade and seafront remain an attractive destination in spite of recent disrepair which has occurred to the locally listed Beachcliffe.

The conservation area also contains some fine public buildings in active use, reflecting the development and independence of the Victorian town. These include secondary and primary schools, four fine church/chapel buildings (although several others have unfortunately been demolished in intervening years), several large club premises, a former cinema, public rooms, hotels, administrative offices and a pier. The original Edwardian library remains in use, although the former public baths on the seafront, whilst retained are now converted to residential use.

Architectural and Historic Character

The development of the Penarth Conservation Area was undertaken predominantly between 1870 and 1900, which explains an absence of examples of late-Georgian, and early Victorian buildings together with the styles associated with them. There are, for example, no large uniformly composed terraces in a classical tradition. Exceptions in age are the late Georgian coastguard cottages in Marine Parade and Tower Hill.

The most important influence on domestic architectural style was the gothic revival reflecting its popularity in architectural theory of the period and "neo-Gothic" influence on design in the wider area, particularly Cardiff. A local school of architects involving names such as Snell, Harris and Richards operated from Cardiff and Penarth itself. They were engaged on many commissions involving the larger terraced, semi-detached and detached house types within the town. Whilst a wealth of architectural detail was used on the main facades of buildings, influenced by a range of styles, there is local unity based upon the use of indigenous materials within a gothic framework.

A particularly noteworthy local architect was John Coates-Carter (1859 - 1927) whose Arts and Crafts influenced work can be found throughout the conservation area. Many of his works are nationally recognised through statutory listing.

A summary of a local style may be described as follows:

Roofs:

Roofs feature steep pitches (often greater than 45°) with prominent gables, occasionally hipped gables and dormers rising flush from the wall face. Gables are finished with ornately fretted bargeboards and finials or feature parapets with decorated bathstone copings, ornate "kneelers" and ball finials. Chimney stacks, sometimes of ornate design and constructed in stone, contrasting brickwork or both materials rise prominently from side elevation and roof. The overall effect is dramatic and picturesque, with strong silhouettes against the skyline.

Surface Treatment of Walls:

Local red and yellow brickwork is used in an expressive way, often in contrast, to achieve a striking visual effect. Local stone is regularly used as a coursed, main facade material in contrast with bathstone or brick quoins, window and door surrounds. This framework is used to give special emphasis to the main outlines of the facade, particularly bay windows. The style is enriched by the wide use of many types of decoration which elaborate the facade (string courses, eaves detail, bay parapets, etc.) in stone, brick, special brickwork, terracotta and tilework.

Windows and Doors:

There is a wide variety of style of window and door opening, always in bathstone or brick dressings. There is an almost universal use of vertically proportioned double hung, box frame sash windows, set in reveals so that a minimum of the frame is visible on the external elevation. Doors in better houses exhibit ornate, detailed surrounds and use elaborate frames with over-and side-lights. Porches are also common, using a variety of stylistic influence, applied to the facade. Ornate, turned timber columns are common in some areas.

In the later period of development, from the mid 1880's, style reflects the growing influence of the "Queen Anne", "Old English" and "Arts and Crafts" movements. This is particularly evident in Victoria Square, All Saints and in the later stages of Plymouth Road, through the use of strong red brickwork, contrasting render, panelling and the elaborate use of steep gables, bays and dormers. Sash windows lose a more simple, plate glass finish in favour of multi-paned upper sashes. There is the wide application of interesting, colourful stained glass in a variety of styles.

Apart from these visual, stylistic influences other common factors provide the key to the character of Penarth's Victorian housing.

Building Materials

The use of local materials in Penarth provides particular identity. Three principle materials are in use which are distributed widely within the conservation area:



Local Limestone

Blue lias limestone originally obtained from local quarries, forms an important facade material on domestic buildings and in external boundary walls. In colour closer to grey than blue, it is not now available locally other than through reclamation although it is worked and can be imported through quarries in Somerset. The original, local stone is sometimes of variable quality. A hard stone, it is prone to lamination / erosion on the exposed areas of buildings or to split where movement of the facade has occurred. The nature of the material, which is hard to work, means that it is "brought to course" in various block sizes. It is always used in conjunction with "dressings" of local red or yellow brick and bathstone.

Brickwork

Smooth yellow and red brickwork produced locally at Cogan and from other local works, is widely used both as a main facade material, in dressings and external walls. It is often used in a contrasting, polychromatic fashion. Large terraces in yellows are particularly evident in Clive Place and Church Road. The later fashion for strong red brickwork is particularly evident in the All Saints and Victoria Square areas. Special brickwork and terracotta is used in a range of detail, particularly at eaves, in string courses and applied ornamentation.



Other Stones

There is the limited use of pennant sandstone which is mostly confined to public buildings and churches, notably at the Library and Trinity Church (Stanwell Road), All Saints (Victoria Square) and on Albert Road Methodist Church. It is always used in conjunction with bathstone dressings. In distinction to other local towns, pennant stone is rarely used in domestic architecture in favour of the local limestone. Bathstone is used as an important dressing material, in bay windows, quoins, in coursing, cornices, parapets and in a wide range of minor details. It is only used as a main facade material in a few commercial buildings, notably at the Windsor Arcade.

Slate

The dominant roofing material is natural Welsh slate although several buildings appear to have been re-roofed using modern false slate substitutes. Many buildings are crowned with decorative ridge tiles and finials which are also a common characteristic within the Conservation Area.

Façade Treatments

A number of buildings have used painted render, and stucco. Several have clay tile hanging to first floor elevations. A range of different colours are used within the conservation area although brick or tile hanging, together with white or neutrally painted render predominate. Most window frames and other joinery are white or black, although the door colours within the area vary widely.



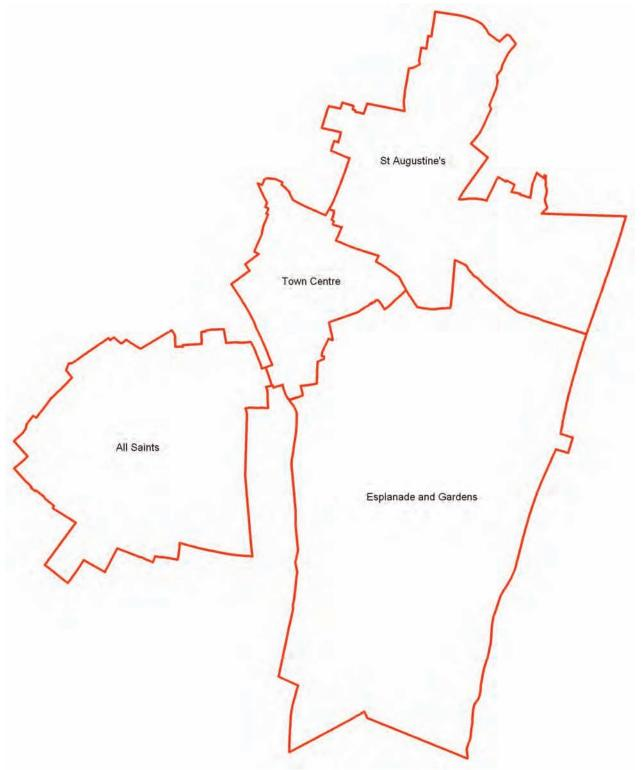
Identification of 'Character Zones'

Within the Conservation Area it is possible to discern a number of different 'character zones'. These are sub areas that have distinctive architectural historic character reflecting periods of development, original functions/activities, specific design and current usage.

Three areas have been identified and are illustrated on the map. It should be noted that the boundaries shown on the map are loosely defined and are only intended to identify areas of different character.

Plan 6: Penarth Conservation Area

Plan of Character Zones (not to scale)



Esplanade and Gardens Character Zone

The Esplanade

This is a particularly important part of the Penarth Conservation Area, characterised by its close relationship with the coastline providing views across the Bristol Channel towards the English coast. It includes some of the Conservation Area's best and worst buildings. There are three Grade II listed buildings, incongruous large modern flat developments and mixed commercial/residential units which front the Promenade.

The three listed buildings include the pier, former Baths and Penarth Yacht Club. These provide examples of Penarth's expansion as a Victorian seaside resort, an image symbolised by the important landmark of the pier. The former Penarth Baths have not been used for recreational use for some years and are now converted for residential use.



The Edwardian terrace of commercial/residential properties, Beachcliffe, is characterised by turrets at either end of the building. The building, at the time of writing, is undergoing works to bring it back into beneficial use.

Modern flat developments have greatly altered the architectural character of the Esplanade. They include the eight storey block known as "Seabank". This prominent building is conspicuous by its scale, massing, architectural materials and details. Another uncompromising modern block of flats is Windsor Court, constructed in 1963, on the site of two Victorian villas.



Marine Parade, Bridgeman Road and Park Road

Along these formal roads, lined with a variety of trees such as chestnut, lime and ash, are concentrated some of the most impressive large semi-detached and detached Victorian villas. They are designed in Gothic and Tudor styles, built out of local limestone, with a few yellow brick examples, and are situated in large landscaped gardens. Several buildings on Marine Parade, (including the grade II listed semi-detached pair of villas at numbers 13 and 14), the west side of Park Road and the south east edge of Bridgeman Road provide showpiece elements.

Along the narrow lane of Tower Hill, are Tower House, the former Coastguard Station and Nos. 1 - 5 Tower Hill, inclusive of No. 2 Marine Parade. These comprise a Grade II listed late Georgian terrace of stone built cottages built for the coastguards and are particularly important for their age and as a reminder of pre-Victorian Penarth.

The two road junctions at Marine Parade, Holmesdale Place and Park Road, and that at Marine Parade, Cliff Road, Alberta Road, Cliff Parade and Raisdale Road form wide featureless junctions.

The townscape in this area has been greatly altered by modern development which fronts the eastern edge of Marine Parade, and between Park Road and Bridgeman Road. On the unaltered, lower density detached plots in the area, the relationship between each house and its surrounding garden is important to the remaining character.

Plymouth Road

Plymouth Road features examples of Victorian speculative development, these three storey houses of smaller scale than the individually designed villas of Marine Parade, are constructed in red/yellow brick and local limestone. The intimacy of the street is enhanced by the canopy of trees of species comprising lime, chestnut and maple.

Victoria Square/All Saints Character Zone

Victoria Square

The setting of this square provides the most impressive example of formal Victorian layout within Penarth. The Church of All Saints, designed by Seddon and Coates-Carter, was started in 1890 and occupies the centre of the space. The Parish Hall, a Grade II listed building, was also designed by Coates-Carter in an "Arts and Crafts" style and completed in 1906. The Square is enclosed by three storey red brick or local limestone terraced and semi-detached Victorian and Edwardian houses. Of the dozen varieties of tree within the Square, the dominant species are oak, cypress and yew, which adds to a sense of enclosure in the area.



The most important buildings fronting the Square are concentrated mostly along the northwest side. These consist of formal composed groups of three storey red brick terrace. The unique character and continuity of the terraces relies on the repetition of scale and detail on the front and side elevations. Front boundary walls in brick with terracotta copings also contribute significantly to the quality of the streetscene.

To the south along Victoria Road the streetscene lacks the imposing qualities of the Square but is greatly enhanced by several Grade II listed buildings. These are Nos. 20 and 22 Victoria Road, a pair of semi-detached houses designed in an "Arts and Crafts" style circa. 1892 by Coates-Carter.

The enclosure of the Square is weakened opposite the Parish Hall by views northwards of the modern flat development (Penarth House) on Stanwell Road. A key view is possible, however, of the spire of Trinity Methodist Church in Stanwell Road. A Grade II listed building, this was completed in 1902 to a design by Jones, Richards and Budgen, architects of Cardiff.

Archer Road, Westbourne Road, Cwrt-y-Vil Road and Stanwell Road

The roads surrounding Victoria Square include the wide, tree lined Westbourne, Cwrt-y-Vil and Stanwell Roads. They comprise semi-detached, two and three storey Victorian houses that were speculatively built at the end of the last century and are constructed in local limestone, red and yellow brick. A majority of houses retain their original features.

An area of particular significance is concentrated at the junction of Archer Road and Victoria Road. These include the large houses at Nos. 25 Victoria Road and 24 Archer Road, Grade II listed buildings built out of red brick with contrasting black and white timber detailing. The adjacent collection of red brick Victorian houses, Nos. 20 and 22 are also Grade II listed.

Royal Buildings and Station Approach

This junction is enclosed by the imposing four storey Royal Buildings, an example of Victorian "parade" style commercial development. Adjacent to the Royal Buildings is the Paget Rooms, a Grade II listed building, designed by the local architect Coates-Carter. It was built on land donated by the Earl of Plymouth in 1906.

On the opposite side of Stanwell Road, the quality of townscape has been greatly undermined by new developments and extensions. This has resulted in the space becoming exposed to views of a modern flat development (Westwood Court).

Station Approach car park is a particularly important space, bounded along its north and south edges by three storey red brick commercial buildings. It lacks enclosure on its east edge along the railway line and there are views to the east of modern developments adjacent to the station buildings, although outside the conservation area.



Town Centre Character Zone

Introduction

In contrast to the residential streets which make much of the conservation area, this character zone is the main commercial area within Penarth and a popular local shopping destination. Much of the area retains its residential scale.

Windsor Road

Originally, this street was designed as a residential area, and fronted by nineteenth century two and three storey terraced town houses with landscaped front gardens. At the beginning of the century these houses were converted into shops.

The upper floors of the original town houses remain visible, as exemplified at No. 16-18 Windsor Road (Starbucks/Spar). Although in a state of disrepair, these illustrate ornate detail. The majority of the retail frontages at ground level have been weakened by inappropriate, modern shopfronts.

Within the town centre the junction of Windsor Road, Windsor Terrace, Albert Road, Stanwell Road and Bradenham Place is dominated by the raised roundabout with a small clock tower. The utilitarian design of the roundabout emphasises the highway function of this space.

An attempt was made at the end of the last century to establish this area as the commercial core of the developing town. This has resulted in several examples of good commercial architecture including the Grade II listed Lloyds Bank building. The facade of the bank, an ashlar fronted three storey block constructed of bathstone, creates an important sense of enclosure to this space. Built at the same time was the Windsor Arcade, designed by Edward Webb and opened in 1898 is also Grade II listed.



Occupying a prominent place on the opposite side of the junction is the Andrews Building with its distinctive white oriel windows. Along the frontage of the building a number of relatively undamaged traditional shopfronts remain at number 36, Windsor Terrace, and numbers 5 and 6, Stanwell Road.

On the west side is number 41, Albert Road a Grade II listed building, built in 1936, used formerly as a Post Office. The adjacent pillar box is also listed for its group value.

Windsor Terrace

Windsor Terrace changes suddenly in land use to a predominantly residential street lined with a variety of trees such as chestnut and lime. It comprises two Victorian terraces built mostly of local limestone (with the exception of numbers 17 to 22 which are rendered) with landscaped front gardens and stone walls. The southern terrace is best preserved, although some houses have been weakened by inappropriate alterations undermining the continuity of the terrace. The northern terrace, is less well preserved, nevertheless, the terrace retains much of its original character.

Glebe Street and Ludlow Lane

With the exception of the relatively unaltered St Fagan's Castle public house, much of Glebe Street at ground level has been subject to alteration out of context with local character. However, the varying heights of buildings along the street and at the junction of Glebe Street and Ludlow Lane form an attractive vista.

The narrow form of Ludlow Lane provides a strong feeling of enclosure despite the reduced height of some buildings along the street.

Stanwell Road

Stanwell Road provides a key link from the town centre to the south and west character areas. The frontages along the road comprise a mixture of shops and offices, and also some residential uses. The most important building is the grade II listed public library situated on the corner of Rectory Road. Completed in 1904 this was designed by the architect Henry Snell in a Jacobean style and is constructed of pennant sandstone masonry laid in thin courses.

Opposite the library is the retail premises of the Washington Building which was originally designed as two large villas by the architect W. D. Blessley of Cardiff and completed in 1895. The modern shopfronts now detract from the architectural design although the upper floors retain much of the original gothic detail.

Adjoining the Washington Buildings on the corner of Herbert Terrace is the Art Deco styled Washington Gallery, formerly a cinema, the building is now in retail use and also houses an Art Gallery run by a charitable trust.

Junction of Stanwell Road, Plymouth Road and Hickman Road

The buildings that front this junction are of a plethora of styles and ages. The most important of which are the highly detailed facades of the Grade II listed numbers 2-10 Plymouth Road. These were originally constructed in 1886 as residential villas, but were later converted into commercial uses.

Opposite, Westbourne School and the distinctive Washington Buildings provide a contrasting but complimentary boundary to this space.

To the south, along the west side of Plymouth Road, the visual quality of the space is weakened considerably by modern commercial buildings. However, key buildings here include the Railway Hotel, a distinctive building, with its imposing red clay tiled roof, and the Turner House Art Gallery, a Grade II listed building, designed in 1888 by the architect Edwin Seward

Hickman Road, Herbert Terrace and Bradenham Place

Hickman Road is fronted along its western edge by two storey semi-detached Victorian houses in landscaped gardens, the majority retaining much of their traditional detailing.

Herbert Terrance and Bradenham Place comprise short terraces of Victorian houses. On Bradenham Place an extensive area of open space is used for car parking to service the commercial uses of Windsor Road. Whilst this detracts from the otherwise strongly enclosed character of the town centre area it provides an essential servicing function.



St. Augustine's Character Zone

Clive Place and Clive Crescent

Clive Place is an important tree lined route linking Albert Road and the town centre to the south and St. Augustine's in the north. It is predominantly characterised by two and three storey Victorian terraces and semi-detached houses set in landscaped gardens. These houses are built out of a local limestone, yellow and red brick.

Clive Crescent has suffered from a number of inappropriate modern detached and semidetached houses. There remain some semi-detached Victorian houses which despite inappropriate alterations retain their character.

At the end of Clive Crescent is a landscaped open space, situated on the headland known as the "Garth". At this point dramatic panoramic views of the Bristol Channel and the Esplanade to the south are possible.

Bradford Place, Kymin Terrace and Beach Lane

The character of this area has been severly diluted by modern flat developments. These are conspicuous by their lack of street frontage, out of scale massing, ill defined public, private and semi-private spaces and inappropriate materials.

Notwithstanding this, Kymin Terrace is an important example of a unified Victorian terrace built out of local limestone although No. 2 is greatly weakened by inappropriate alterations. Its setting is enhanced by its relationship with the adjacent landscaped open space at Kymin Gardens.

An important pedestrian link can be found alongside the gardens from Kymin Terrace to Beach Road.

Beach Road

Beach Road provides the boundary between the north and south character areas. Numbers 1 to 12 are large semi-detached villas, constructed out of local limestone, and are set in landscaped gardens facing Alexandra Park.

Off Beach Road is the Kymin, which is run by the Penarth Town Council. The building sits in spacious landscaped grounds and forms an important backdrop to Beach Road.

Belle Vue Gardens

The buildings surrounding the gardens range between one and three storeys, creating a strong feeling of enclosure to this important area within the Conservation Area. The predominant materials include yellow brick, red brick and local limestone. Although many of the buildings have been damaged by inappropriate alterations the area retains a strong character.

Key buildings include the Albert Road Methodist Church, opened in 1906, and Albert County Infant School. The school, built out of local limestone, was designed by Henry Harris, and opened in 1876. It was extended to designs by Coates Carter in 1883. Its handpainted murals of schoolchildren were painted in 1886 by Norton Nance. Adjacent is another key building, the red brick two storey former offices of Penarth Urban District Council, called "Belle Vue". Designed in 1890 by Havelock E. Cornish, its chateau styled twin turrets provide an attractive roofscape.

St. Augustine's Church

St. Augustine's Church, designed by Butterfield and completed in 1866, is the most important strategic landmark within the conservation area. At around 70 metres above sea level it occupies the highest ground in Penarth. When viewed from Cardiff Bay it provides a dramatic impression of the town's setting upon the headland. It is a Grade I listed building, built on the site of a smaller church building and ancient religious settlement. The 30 metre saddle-backed tower sits prominently on the skyline.

The church sits within its own informally landscaped graveyard area with a collection of mature trees and bounded by a stone retaining wall. Impressive panoramic views of Cardiff Bay can be experienced northwards over the rooftops of the two storey terraced houses that step down the headland.

To the west, the grounds of the church are bounded by a terraced row of three storey Victorian houses, built in local limestone.

To the south, the character of this important space has been weakened by the inappropriate semi-detached modern housing units, however, long views of the Bristol Channel can be experienced between them



Church Avenue

This forms one of the most important townscape features in Penarth. The street was laid out at the same time as the construction of St. Augustine's Church and provides an important vista of the Church tower. There are two terraces of two storey houses in red brick which create a strong feeling of enclosure and intimacy along the street. There are instances of inappropriate alterations and extensions to some of the houses and unsympathetic new developments have also weakened the character of the Avenue.

Paget Terrace, Paget Place and John Street

Paget Road and Paget Terrace command spectacular views of Cardiff Bay. They are characterised by three storey, bay fronted terraced houses, raised above the pavement. The majority of the frontages have been greatly altered, and the roofscape is extensively damaged by out of scale dormer windows.

Paget Place is a made up of two storey semi-detached Victorian houses. They are constructed of red brick, yellow brick or local limestone and set in gardens fronting a tree lined street. Situated nearby is the important local landmark of Headlands School, a grade II listed building. The four storey school, built of local limestone and Radyr Stone, with red and blue brick detailing, was originally completed as the Penarth Hotel in 1868 by the Taff Vale Railway Company.

John Street is fronted by two storey terraced housing finished in local limestone or smooth stucco. The street's traditional character has been weakened by inappropriate alterations to some houses. Nevertheless, it has remained a more composed urban setting of some interest, enhanced visually by the views of Headland School.

Positive Buildings -

The Contribution of Key Unlisted Buildings

A number of key unlisted buildings have been identified as 'positive buildings' and these are marked on the Appraisal Map. Positive buildings are those which make a positive contribution to the special architectural or historic interest of the conservation area. Criteria for selection are given in Appendix 1.

Green Spaces and Biodiversity

Throughout the conservation area, many of the streets are enhanced by mature trees intrinsically important to the character of the streetscape. It is essential that these trees are retained. Tree Preservation Orders exist throughout...

Problems, Pressures and Capacity for Change

Penarth is an important settlement within the Vale of Glamorgan that has undergone a significant amount of change in the late 20th century. These changes have led to a number of problems and pressures within the conservation area.

Within the conservation area there are a number of threats to its character and appearance. Whilst condition, generally, is good, there are individual cases where major maintenance, repair or reinstatement of lost features is required. The gradual erosion of historic features, such as historic windows and doors, within the area is predominantly caused by a lack of maintenance not only to underused and unused properties, but also inhabited properties. This can result in insensitive alterations such as inappropriate replacement windows and doors.

Economic pressures to develop must be dealt with in a manner that gives due consideration to the impact of development within its context and on the character and appearance of the Conservation Area. These include the immediate site, wider views and vistas and mature trees. The occupancy level of shops and offices is partly dependent on the wider economy and empty shops and offices, or upper floors, erode the vibrant character of the town.

Commercial pressure to use corporate signage or to enlarge single shops would increase the impact of the commercial operation and reduce the rhythm of frontages to buildings. As the Conservation Area covers the commercial centre of the town it is the vehicular hub of the settlement. The impact of vehicles is therefore significant and likely to increase in the future. Parked cars adversely affect the appearance of the Conservation Area while noise and disturbance from vehicles affects the amenity of the area.

Problems include:

- Inappropriate/unauthorised alteration of historic buildings by a combination of small alterations such as windows and doors although this has been somewhat reduced through the introduction of an Article 4(2) Direction;
- The poor quality of design of some past pre-designation development;
- Empty buildings in poor condition;
- Impact of traffic in the town centre and to a lesser degree in congested side streets which also compromises the quality of the pedestrian environment;
- Unsurprisingly in view of the popularity of Penarth during the summer months, there is considerable demand for car parking, which is of a low standard in terms of function, appearance and capacity;
- Need for boundary changes to reflect the content of the conservation area.
- The unsympathetic display of advertising. There are many examples where the signage is oversized, badly designed and of poor quality materials.

Pressures include:

- Ongoing high traffic levels leading to impact in terms of traffic management measures, signage and conflict with pedestrians;
- Significantly limited development opportunities;
- The popularity of the town as a tourist destination.

Capacity for change:

- Capacity for change is limited to enhancement opportunities, mainly restoring lost features to buildings, or replacing negative features.

Negative Factors

There are a number of elements which detract from the special character of the area, and which offer potential for beneficial change. They are:

- Although Penarth is a conservation area with an Article 4(2) Direction² in place a number of damaging alterations have occurred – some may have occurred before the Article 4(2) Direction.

- The dominance of inappropriate shop fascias and illuminated signs.

- Unsympathetic modern development: there are several infill developments built prior to conservation area designation, which seriously impair the character of the area, having no relationship in style, materials or scale to the adjacent traditional buildings.

- Street parking has a serious impact on the character of the area. The town centre area is the worst affected.



- There are areas where a proliferation of traffic signage, street furniture and general clutter detracts from the street scene. An audit of street clutter and removal of unnecessary items would improve the area.

Summary of Issues

The following issues have been identified with regard to the 'negative factors' identified above and include the views of the local community as part of the preliminary public consultation exercise. They provide the basis for the Management Plan. These issues will be subject to regular review by the Council and new ones may be added in the future:

- There is a need to conduct a review of the boundary of the conservation area to ensure that it remains relevant;
- The protection of townscape features and open space which contribute positively to the character or appearance of the conservation area;
- Continued control over the alteration of buildings is required;
- A need to review the Article 4(2) Direction to ensure its relevance;
- A need for improved shopfront design;
- Recognition of buildings of interest through the identification of buildings of local significance;
- The importance of raising standards of design of new development in the conservation area;
- Recognition of buildings and land in poor condition;
- The importance of traffic management within the conservation area.

² The Article 4(2) Direction applies to single family dwellings

Management Plan

- Boundary Review
- Landscape and Open Space
- Expectation in Design
- Control over Alterations to Buildings
- Recognition of Buildings of Interest
- Land and Means of Enclosure
- Traffic Management, Signage and Street Furniture
- Guidance and Review

Management Plan

Introduction and Purpose of the Management Plan

The designation of a conservation area is a means to safeguard and enhance the sense of place, character and appearance of our most valued historic places. Conservation areas are, nevertheless, living environments which, despite their history, will continue to adapt and develop. This reality is made clear in government policy regarding their management.

Part One of this document provides a character appraisal of the area. It is designed to provide a record of the best attributes within the historic town and identifies positive and negative features. It provides an outline of the main issues affecting its character.

Part Two, the Management Plan, is designed to progress the issues identified in the Appraisal and provide a focus on the future management of the town's historic environment. In this it builds upon existing national and local policies as contained in Planning Policy Wales, TAN 12 (Design) and the adopted Unitary Development Plan for the Vale of Glamorgan.

The Management Plan contains the following:

1. Boundary Review

2. Landscape and Open Space

- 2.1 Open Space Within the Built-up Area
- 2.2 Treescape
- 2.3 Protection and Repair of Historic Stone Boundary Walls, Gate Piers, Railings and Hedging
- 2.4 Views

3. Control Over Alterations to Buildings

- 3.1 Cumulative Impact of Small Alterations
- 3.2 Upper Floor Alterations to Commercial Buildings, Buildings in Mixed Use and Flats
- 3.3 Satellite Dishes and Antennae

4. Recognition of Buildings of Interest

- 4.1 County Treasures: Buildings Listed of Architectural or Historic Importance
- 4.2 County Treasures: Locally Listed Buildings
- 4.3 'Positive Buildings'
- .4 Repairs to Historic Buildings

5. Land and Means of Enclosure

- 5.1 Expectation in Design
 - 5.2 Buildings and Land in Poor Condition

6. Traffic Management, Car Parking, Signage and Street Furniture

7. Guidance and Review

4

- 7.1 Provision of Guidance Within the Conservation Area
- 7.2 Monitoring and Review

1. Boundary Review

As part of the Appraisal a thorough survey and review of the existing boundaries of the conservation area was undertaken. This concluded that a number of boundary revisions would improve the extent to which the designation accurately reflects the special character of the area.

The recommendation to remove some parts from the Conservation Area is based on conclusions of the survey. It is considered that these parts do not have any specific architectural or historic special interest.

Recommendations:

The following amendments to the boundary of the Penarth Conservation Area are proposed:

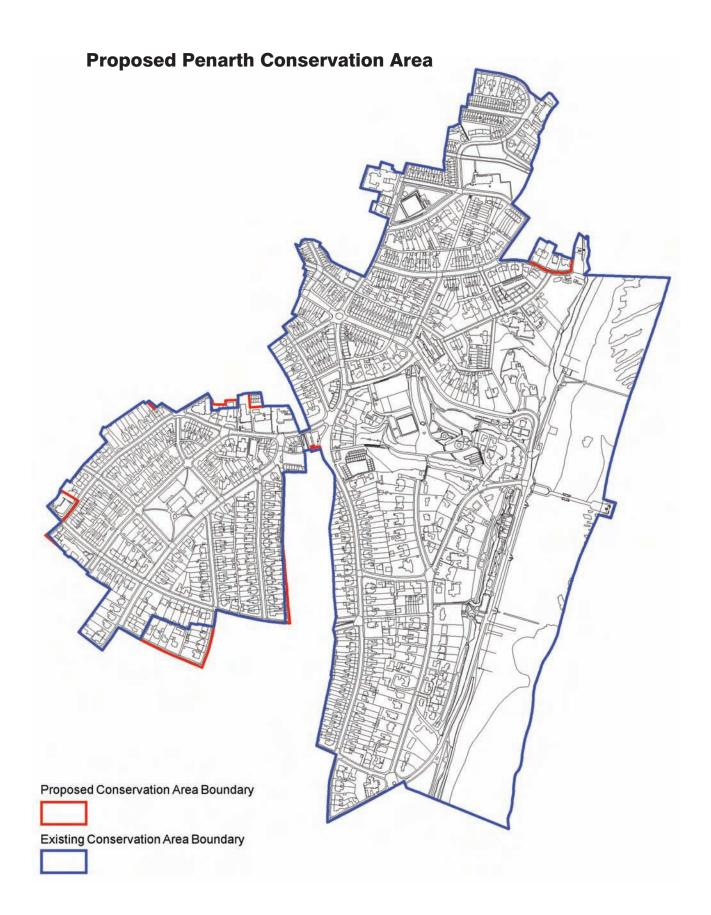
The exclusion of:

- (a) 7 10 Clive Crescent;
- (b) the Surgery, Stanwell Road;

The inclusion of:

- (c) 13 19 (odds) Clinton Road;
- (d) 3 11 Lower Cwrt-y-Vil Road.

The proposed Conservation Area is illustrated on the following page.



2 Open Space

2.1 Open Space within the Built-up Area

The Appraisal recognises certain key internal open spaces as identified on page 17 of the Appraisal.

Much of this space is in areas dedicated for public access in parks and gardens, however, other open space is recognised as being of particular value in the contribution made to the overall layout, form and character of the conservation area. Such land is in a variety of uses, and includes private gardens to large houses as well as publicly accessible parks and gardens.

Recommendation:

Within Penarth, recognition is given to the contribution made to the character of the conservation area by indigenous open space in private gardens and public parks. The Council will resist proposals for new housing in these areas unless it can be demonstrated that there is no adverse impact on the character of the conservation area.

2.2 Treescape

The law protects all trees in the conservation area over a certain size. Additionally, there is already protection of major trees and tree groups through tree preservation orders. Treescape and hedging make a more significant contribution to the character and setting of the conservation area beyond the historic core of the town, most notably in Llanblethian. Here specimen trees in gardens and hedging make a major contribution to the setting of buildings and enclosure.

Recommendation:

The Council will not support proposals which result in the cutting down, topping or lopping of a tree (except in special circumstances) within or which affects the setting of the conservation area. Where the loss of a tree is unavoidable, the Council will seek the replanting of a new tree with a species which is native or traditional to the area.

2.3 Protection and Repair of Historic Stone Boundary Walls, Gate Piers, Railings and Hedging

Many boundaries in the conservation area are defined by brick or local limestone rubble walls.

There has been a loss of these walls where routine maintenance and rebuilding of fallen sections have been neglected, or where access for parking and servicing have been insensitively provided (e.g.) Boundary walls, which enhance the character of the conservation area should be correctly repaired, and wherever possible, retained.

In addition, many properties exhibit combinations of stone walling, gate piers, railings and hedging which contribute to the historic character of frontages and to the street scene. It is also essential that these details are repaired and retained in proposals.

New development should seek to reflect, where appropriate, the traditional form of forecourt enclosure, using local materials and detailing.

Recommendation:

In development proposals the Council will seek to resist proposals to remove or significantly alter traditional boundary walls, railings and hedging, or for new boundary treatments which fail to respect the form and materials of traditional boundary treatments in the area. The Council will seek to encourage the maintenance and repair of traditional boundary walls.

2.5 Views

There are many short and long views into, out of and through the conservation area which make a positive contribution to its special character. The most important views are identified on the Appraisals Map.

Recommendation:

The Council will seek to ensure that all development respects the important views within, into and from the conservation area as identified in the Appraisal. The Council will seek to ensure that these views remain protected from inappropriate forms of development.

3. Planning Control Over Alterations to Buildings

3.1 Cumulative Impact of Small Alterations:

Small changes can, together, have a cumulative effect that damages the appearance of historic buildings and erodes the special character of the conservation area. Such changes include the replacement of front doors and windows with plastic 'imitations', changing roof materials, the loss of chimneystacks, painting over brickwork or constructing obtrusive porches and boundary walls.

An existing Article 4 Direction covers a part of the Penarth Conservation Area to bring some of these changes to domestic property within the control of the planning system.

An 'Article 4 Direction' applies to houses in single occupancy. Where houses are divided into flats or where buildings are in other uses, such as shops and offices, the controls already exist. In these cases, it is important to ensure that equivalent development management standards are being applied.

It is also vital that breaches of Article 4 controls are addressed promptly so that the system does not fall into disrepute. It is recommended that a photographic survey is undertaken as a baseline record for measuring change. This will enable building condition to be monitored and will provide evidence for effective enforcement.

Recommendation:

The Council will:

- Review the scope of the 'Article 4 Direction' to ensure it remains relevant;
- Review the 'Article 4 Direction' in respect of single residential properties to ensure all those identified as locally listed County Treasures and positive buildings in the Appraisal are included within the Direction.
- Where expedient take prompt enforcement action against infringements of the Article 4 Direction.
- Support compliance monitoring by means of a regular baseline photographic survey.
- Promote the restoration of traditional architectural detailing to historic facades subject of the Direction;
- Provide new information and advice in support of the Direction.

3.2 Upper Floor Alterations to Commercial Buildings and Residential Properties in Flats

The town centre of Penarth contains diverse uses which include pubs, shops and cafes. These commercial uses are valuable in terms of the contribution they make to its character. The appearance and setting of such uses within the historic town is subject to careful consideration and control in the form and design of replacement shop fronts and signage. In addition, changes to details above such units and to flats (such as windows) remain a material alteration which may require planning permission.

The Council has existing general guidance relating to the design of traditional shopfronts and signage within its historic towns and this is widely used in support of advice relating to alterations to these elements.

Recommendations:

The Council will:

- Apply controls over shopfronts and signage in accordance with its adopted Shopfront Design Guide.
- Through planning control, monitor and encourage the appropriate replacement of external details in respect of the upper floors of commercial buildings and residential properties in flats.

3.3 Satellite Dishes and Antennae

The rules governing satellite dishes/antennae within the conservation area are significantly more restrictive than elsewhere. Such installations are not permitted development if they lie on a chimney wall or roof slope which both faces onto and is visible from a highway.

Recommendation:

The Council will not support planning applications relating to the provision of satellite dishes and antennae which are proposed to chimneys, walls and roof slopes which are visible within the conservation area from a highway where they will cause visual harm.

4. Recognition of Buildings of Interest

4.1 County Treasures: Listed Buildings of Special Architectural or Historic Interest

Penarth is noted for its historic architecture. This is recognised in the large numbers of listed buildings contained within the conservation area, with a high concentration within the terraced frontages of the town centre.

Alterations to these buildings are subject to the closest scrutiny. In recognition of the great interest of individual buildings within Penarth, an audit of historic assets is included in the Management Plan as Appendix 2.

4.2 County Treasures: Locally Listed Buildings

Some buildings and structures, although not contained within the statutory list of buildings of architectural and historic significance are, nevertheless, of local interest. Whilst the existing County Treasures Survey (adopted in 2008) contains nineteen existing entries, the Appraisal has identified a number of additional candidates for inclusion on the Inventory.

Supplementary Planning Guidance to the adopted Unitary Development Plan (1996-2011) discusses the implications in policy terms for locally listed buildings on the County Treasures list and identifies criteria for inclusion.

Recommendation:

The Council will, as part of a future review of the list of County Treasures, support the inclusion of:

- Rotary Club clock;
- Plymouth Rooms, Stanwell Road (Masonic Hall);
- 1 27 Victoria Square;
- 14 18 (evens), 23, 24 30 (evens) Victoria Road;
- 1 Cwrt-y-vil Road;
- Stanwell School.

4.3 'Positive Buildings'

These have been identified as part of the Appraisal process and are marked on the Appraisal Map. They are individual or groups of buildings which retain all or a high proportion of their original architectural detailing and make a positive contribution to the special architectural or historic interest of the conservation area. The criteria for their selection are identified in Appendix 1.

In the recognised contribution that these make to the character of the conservation area, alterations made to them will be subject to more careful evaluation. There will also be a general presumption against their demolition and loss.

Recommendation:

In accordance with Welsh Government guidance contained within Circular 61/96 the Council will adopt a general presumption against the demolition of positive buildings with proposals to demolish such buildings assessed against the same broad criteria as proposals to demolish listed buildings. Any application for the demolition of a positive building will therefore need to be justified as to why the building should not be retained.

4.4 Repairs To Historic Buildings

The conservation area contains a diverse range of building types of varying periods of development up to the first world war. After this, development in the historic town appears to have slowed until a further period of growth after the second world war. Historic buildings are characterised by their construction in local stone, with slate roofing, rendering and traditional window and door patterns. Boundary walling in stone and the use of iron railing s and gates are also important in framing the setting of buildings.

There has been significant damage done by the progressive loss of traditional details in Penarth. In addition, there is evidence that using inappropriate technology is a further factor in the general decline of the appearance of some historic buildings. This may be due to a number of factors, including lack of awareness on the part of owners, a lack of appropriate contracting skills and cost.

These were issues intended to be addressed by the introduction of the Penarth Town Scheme in the late 1990s. Through this, grant aid was made available through the Council and Cadw, Welsh Historic Monuments for the accurate renovation and repair of buildings.

In the intervening years, the need for a similar scheme has not diminished although the provision of funding and means of support for such a proposal would need to be established.

Recommendations:

An evaluation will be made of the demand for grant aided repairs to historic buildings in the conservation area, together with the available sources of the funding required to support such a scheme.

The Council will provide and make available supporting information designed to improve awareness of issues relating to elemental detail and small repair.

5. Land, Development and Design

5.2 Expectation in Design

Consideration of, and response to planning applications is a key means by which the character of the conservation area can be influenced. Whilst there is evidence of some insensitivity in the design of new buildings since the original designation, the opportunity for better consideration and debate of planning applications is now available through stronger policies contained in the Unitary Development Plan, Supplementary Planning Guidance to the adopted Unitary Development Plan, TAN 12[°] and by the introduction of mandatory 'Design and Access Statements'⁴. As a result, fundamental considerations such as the approach taken by the designer to contextual design, the density, form and scale of new buildings, the composition of facades and the use of detailing and materials require to be clearly illustrated and assessed in planning applications.

Existing buildings which are unsympathetic to the character of the Conservation Area will not be regarded as a valid precedent for further uncharacteristic development.

Recommendation:

Applications for planning permission will be required to illustrate full details of a proposal and promote high standards of design. Applications should demonstrate the evaluation of the design of new proposals in their setting, where appropriate by clearly illustrating adjacent buildings in context.

5.3 Buildings and Land in Poor Condition

The Appraisal suggests that, in general, the conservation area appears well cared for. However, a number of sites appear to be unkempt. The condition of these sites requires to be maintained to avoid further deterioration.

The Council will support beneficial and creative new uses for vacant buildings, where these respect the character of the building and the Conservation Area. Where buildings are unoccupied and await a long term use, appropriate temporary uses will be encouraged. Such uses should not require significant internal or external alterations, particularly where these would reduce the flexibility of the building in the future.

Recommendation:

Where sites or buildings are in a poor condition and the appearance of the property or land are detrimental to the surrounding area or neighbourhood, consideration will be given to the serving of a Section 215 Notice. This notice requires proper maintenance of the property or land in question, and specifies what steps are required to remedy the problem within a specific time period.

6.Traffic Management, Car Parking, Signage and Street Furniture

Traffic flowing through the town centre remains heavy. During peak periods, traffic and parking can overwhelm the setting of the historic frontage. Associated with the need to manage and control traffic and the parking of vehicles, a large amount of street signage and road marking has been provided.

Car parking is a particular issue in Penarth, with congestion of the town centre at peak times. There is informal parking available on the street.

Recommendation:

The Council will undertake a comprehensive study and audit relating to the provision of traffic management measures, including car parking and street furniture. It will agree a palette of designs, materials and components as a basis for future repair and replacement in highways, based upon good practice guidelines for the management of traffic and public spaces in historic towns.

7. Guidance and Review

7.1 Provision of Planning Guidance Within the Conservation Area

Consultation with the local community suggests that there is a need for additional design guidance and leaflets about the conservation area that builds upon existing supplementary planning guidance and advisory leaflets.

Recommendation:

The Council will consider preparing Supplementary Planning Guidance notes that would assist in retaining the area's prevalent historic character and appearance and promote awareness of the value and importance of the Conservation Area, e.g. written advice regarding:

- Good Practice in the Repair of Historic Buildings
- Development Affecting Conservation Areas
- Management of Trees

7.2 Monitoring and Review

Recommendation:

This document should be reviewed every five years from the date of its formal adoption. A review should include the following:

- A survey of the Conservation Area including a full dated photographic survey to aid possible enforcement action;
- An assessment of whether the various recommendations detailed in this document have been acted upon, and how successful this has been;
- The identification of any new issues which need to be addressed, requiring further actions or enhancements;
- The production of a short report detailing the findings of the survey and any necessary action;
- Publicity and advertising.

Criteria for the Selection of Positive Buildings

For the purposes of this conservation area appraisal, a positive building is an unlisted building that makes a positive contribution to the special architectural or historic interest of the conservation area.

The criteria for assessing the contribution made by unlisted buildings to the special architectural or historic interest of a conservation area are given below.

Any one of these characteristics could provide the basis for considering that a building makes a positive contribution to the special architectural or historic interest of a conservation area and is therefore identified as a 'positive building':

- Is the building the work of a particular architect of regional or local note?
- Has it qualities of age, style, materials or any other characteristics which reflect those of at least a substantial number of the buildings in the conservation area?
- Does it relate by age, materials or in any other historically significant way to adjacent listed buildings, and contribute positively to their setting?
- Does it individually, or as part of a group, serve as a reminder of the gradual development of the settlement in which it stands, or of an earlier phase of growth?
- Does it have significant historic association with established features such as the road layout, burgage plots, a town park or a landscape feature?
- Does the building have landmark quality, or contribute to the quality of recognisable spaces, including exteriors or open spaces with a complex of public buildings?
- Does it reflect the traditional functional character of, or former uses within, the area?
- Has it significant historic associations with local people or past events?
- Does its use contribute to the character or appearance of the conservation area?
- If a structure associated with a designed landscape within the conservation area, such as a significant wall, terracing or a minor garden building, is it of identifiable importance to the historic design?

Audit of Historic Assets

The following consists of an audit of historic assets in the Penarth Conservation Area.

Scheduled Monuments

The Ancient Monuments and Archaeological Areas Act 1979 defines a monument as, "any building, structure or work, whether above or below the surface of the land, and any cave or excavation" or any site comprising the remains of such things or comprising any "vehicle, vessel, aircraft or other movable structure or part thereof." A scheduled monument is any monument included in the schedule to the Act. Once scheduled, consent for any works is required from Cadw. Most scheduled monuments are archaeological sites or ruined buildings. Ecclesiastical buildings in use or inhabited buildings cannot be scheduled. Not all ancient monuments are scheduled, the term "ancient monument" actually has a wider meaning which includes both scheduled monuments and any other monument which is considered to be of national importance.

Penarth Churchyard Cross

Churchyard cross with involved recent history:

- in 1901 a two-step base and the 'stump of a cross', possibly unconnected structures;
- in 1950 a complete cross is described, upon a three-step base;
- in 1982 a socket stone, holding a shaft-stump, 0.3m high, is left upon the recent base, the remainder of the restored monument having been removed to the church

Listed Buildings

A 'listed' building is a building or structure deemed of architectural or historic interest and included on a list compiled by Cadw, a part of the Welsh Government. Thereafter it is protected in law.

All listed buildings are of National significance and have been identified because of their importance in terms of architectural design, building type, and form, and/or because of the techniques or craftsmanship used in their construction and decoration. Some buildings have been included for reasons of historic interest. These include buildings which illustrate important aspects of the nation's social, economic, cultural or military history or which have historical associations with people or events important to Wales. Each building or structure is graded in terms of importance; either Grade I, II* or II. Grade I and Grade II* designations indicate that such buildings or structures are considered of an exceptional quality/importance in terms of their national significance.

41 Albert Road (Post Office)
Pillar Box outside the Post Office, Albert Road
Albert Road County Infants School
School House, 17 Albert Road
Telephone Call-Box on the edge of Albert Road (Gardens)
Cenotaph, Alexander Park
20 Archer Road
22 Archer Road
24 Archer Road
25 Victoria Road
North Lodge to Windsor Gardens (Piermaster's Lodge)
St Augustine's Parish Church, Church Place South
Telephone Call-Box at the corner of Church Avenue and Clive Place
Former Penarth Baths, Esplanade

Penarth Yacht Club House Telephone Call-Box, in front of Pavillion and Pier Penarth Pier including Pavilion and Shops 13 Marine Parade (Greylands) 14 Marine Parade (Leigh Holme) Coastguard Cottage, No 2 Marine Parade (See 1-5 Tower Hill Avenue) Headlands School, Paget place 2 Plymouth Road 4 Plymouth Road 6 Plymouth Road 8 Plymouth Road 10 Plymouth Road Turner House Art Gallery, Plymouth Road Telephone Call-Box close to Junction with Stanwell Road and Plymouth Road Public Library, Stanwell Road Telephone Call-Box outside Nos 5 & 5a, Royal Buildings, Station Approach 1 Tower Hill Avenue 2 Tower Hill Avenue 3 Tower Hill Avenue 4 Tower Hill Avenue 5 Tower Hill Avenue Paget Rooms, Victoria Road 20 Victoria Road 22 Victoria Road (St Margarets) All Saint's Parish Hall, Victoria Square Windsor Arcade Building Lloyd's Bank, Windsor Road Trinity Methodist Church Church Hall attached to Trinity Methodist Church

Locally Listed 'County Treasures'

County Treasures are those buildings and structures that are considered to be of insufficient value to warrant inclusion in the statutory list, but nonetheless are deemed worthy of local recognition.

3 Marine Parade 4 Marine Parade 7 Marine Parade 8 Marine Parade 9 Marine Parade 10 Marine Parade 12 Marine Parade Albert Road Methodist Church Alexandra Lodge, Alexandra Park Alexandra Park All Saints Church, Victoria Square Award-winning House, Raisdale Road Bandstand, Windsor Gardens Baptist Church Sunday School, Stanwell Road Beachcliff and Seacot, Bellevue, Albert Road Coastguard Rocket Carriage, Tower Hill Coastguard Storage Building, Tower Hill **Dingle Bridge**

Italian Gardens Italian Gardens, Public Shelter, Esplanade Joseph Parry Memorial Stone, St. Augustine's Churchyard Letter Box in Stone Wall at Windsor Terrace and Rectory Road Mediterraneo, Esplanade Numbers 23 and 25, Archer Road Raisdale , Raisdale Road Royal Buildings East and Station Approach, off Stanwell Road Royal Buildings West, off Stanwell Road Skomer / Holm House, Marine Parade South Lodge, Windsor Gardens Stanwell Road Baptist Church The Kymin, Beach Road The Old Rectory, Rectory Road The Railway Hotel Public House, Plymouth Road Tower Hill - Coastguard Look-out Tower Washington Gallery, Stanwell Road Washington Hotel Complex, Stanwell Road West House, Stanwell Road Windsor Gardens

Appendix 3 References and Useful Information

Local Generic Guidance

Advice for owners of properties in Conservation Areas can be found in the leaflet A Guide to Living and Working in Conservation Areas, which is available on line on the Council website at www.valeofglamorgan.gov.uk

Bibliography

- 1. Statutory List of Buildings of Special Historic or Architectural Interest
- 2. Vale of Glamorgan Council, Penarth Appraisal, 1995
- 3. Vale of Glamorgan Council, County Treasures, 2007
- 4. Thorne, R (1975) Penarth A History
- 5. Thomas, BA (1997) Penarth: The garden by the sea

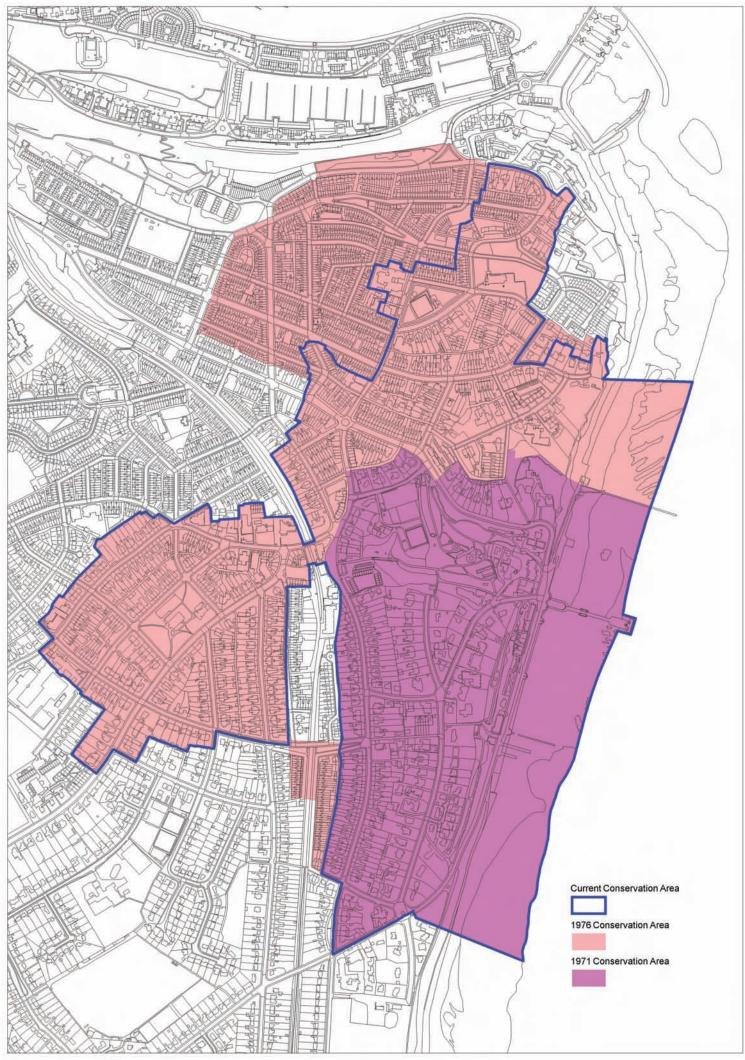
Contact Details

For further advice and information please contact the Conservation and Design Team at:

Planning and Transportation Policy, Vale of Glamorgan Council, Dock Office, Barry Docks, CF63 4RT

Tel: 01446 704 628 Email: planning&transport@valeofglamorgan.gov.uk

Previous Boundary Changes



Appendix 5 - Penarth Article 4(2) Direction

Additional powers over minor development to houses in single occupation are applied in the Penarth Conservation Area. The effect of these additional controls is to require planning permissions for alterations to elements such as hardstandings, windows, doors, roofs, the insertion of rooflights, boundary walls and gates which front onto a highway or open space.

A list of properties included in the direction is below.

A list of properties mendeed in the direction is below.	
Raisdale, Alberta Road	15 Church Avenue
1 Archer Road	17 Church Avenue
3 Archer Road	19 Church Avenue
5 Archer Road	21 Church Avenue
7 Archer Road	23 Church Avenue
9 Archer Road	The Bungalow Church Avenue
11 Archer Road	4 Church Avenue
17 Archer Road	6 Church Avenue
23 Archer Road	8 Church Avenue
25 Archer Road	1 Church Road
25a Archer Road	7 Church Road
25b Archer Road	8 Church Road
4 Archer Road	9 Church Road
6 Archer Road	10a Church Road
8 Archer Road	11 Church Road
12 Archer Road	12 Church Road
14 Archer Road	4 Clive Crescent
16 Archer Road	5 Clive Crescent
18 Archer Road	6 Clive Crescent
26 Archer Road	1 Clive Place
28 Archer Road	2 Clive Place
Bradford Cottage Beach Lane	3 Clive Place
The Coach House Beach Lane	5 Clive Place
Kymin Cottage Beach Lane	6 Clive Place
11 Beach Lane	7 Clive Place
6 Beach Road	9 Clive Place
7 Beach Road	10 Clive Place
7a Beach Road	11 Clive Place
8 Beach Road	12 Clive Place
9 Beach Road	13 Clive Place
10 Beach Road	14 Clive Place
1 Bradenham Place	15 Clive Place
2 Bradenham Place	16 Clive Place
3 Bradenham Place	18 Clive Place
8 Bradenham Place	19 Clive Place
Waltham Bradford Place	20 Clive Place
2 Bradford Place	21 Clive Place
4 Bradford Place	22 Clive Place
Fairfield House Bradford Place	23 Clive Place
Clive House Bradford Place	24 Clive Place
1 Church Avenue	25 Clive Place 26 Clive Place
3 Church Avenue	
5 Church Avenue	27 Clive Place 30 Clive Place
9 Church Avenue	30 Clive Place 31 Clive Place
11 Church Avenue	33 Clive Place
13 Church Avenue	SS GIVE FIACE

34 Clive Place 35 Clive Place 37 Clive Place 38 Clive Place 39 Clive Place 40 Clive Place 43 Clive Place 44 Clive Place 48 Clive Place 50 Clive Place 52 Clive Place 54 Clive Place 1 Cwrt-y-Vil Road 2 Cwrt-y-Vil Road 3 Cwrt-y-Vil Road 4 Cwrt-y-Vil Road 5 Cwrt-y-Vil Road 6 Cwrt-y-Vil Road 7 Cwrt-y-Vil Road 8 Cwrt-y-Vil Road 9 Cwrt-y-Vil Road 11 Cwrt-y-Vil Road 12 Cwrt-y-Vil Road 13 Cwrt-y-Vil Road 14 Cwrt-y-Vil Road 15 Cwrt-y-Vil Road 17 Cwrt-y-Vil Road 18 Cwrt-y-Vil Road 19 Cwrt-y-Vil Road 20 Cwrt-y-Vil Road 21 Cwrt-y-Vil Road 23 Cwrt-y-Vil Road 24 Cwrt-y-Vil Road 25 Cwrt-y-Vil Road 26 Cwrt-y-Vil Road 27 Cwrt-y-Vil Road 28 Cwrt-y-Vil Road 29 Cwrt-y-Vil Road 7 Hickman Road 8 Hickman Road 9 Hickman Road 11 Hickman Road 12 Hickman Road 13 Hickman Road 14 Hickman Road 15 Hickman Road 16 Hickman Road 17 Hickman Road 18 Hickman Road 19 Hickman Road The Cottage Jubilee Lane 1 Kymin Road 1 Kymin Terrace 2 Kymin Terrace 3 Kymin Terrace 4 Kymin Terrace

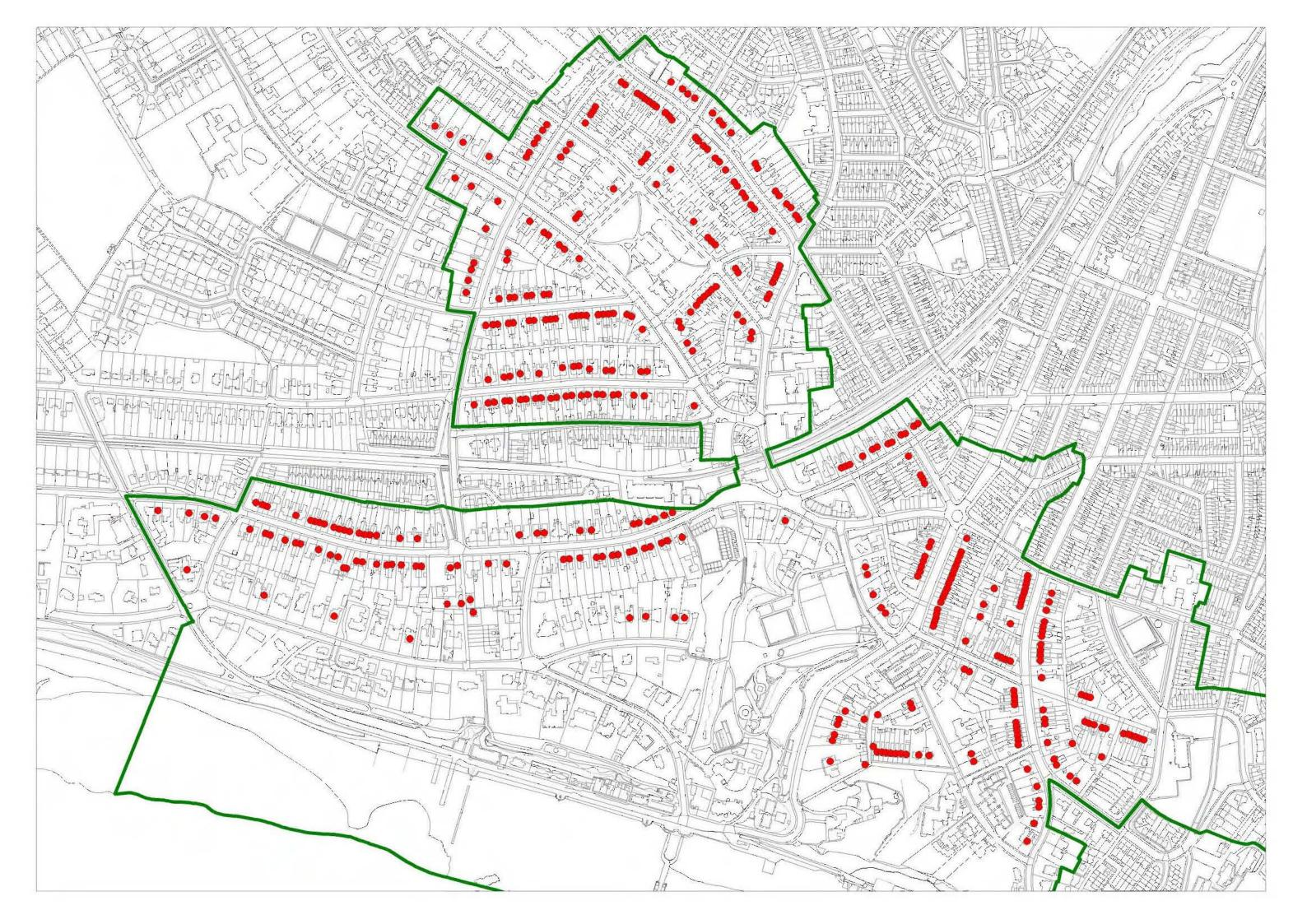
5 Kymin Terrace 6 Kymin Terrace 7 Kymin Terrace 8 Kymin Terrace 9 Kymin Terrace 7 Marine Parade 10 Marine Parade 13 Marine Parade 6 Park Road 7 Park Road 9 Park Road 10 Park Road 3 Plymouth Road 5 Plymouth Road 7 Plymouth Road 9 Plymouth Road 11 Plymouth Road 12 Plymouth Road 13 Plymouth Road 14 Plymouth Road 16 Plymouth Road 18 Plymouth Road 20 Plymouth Road 22 Plymouth Road 23 Plymouth Road 24 Plymouth Road 25 Plymouth Road 26 Plymouth Road 28 Plymouth Road 30 Plymouth Road 32 Plymouth Road 33 Plymouth Road 35 Plymouth Road 36 Plymouth Road 38 Plymouth Road 39 Plymouth Road 40 Plymouth Road 46 Plymouth Road 50 Plymouth Road 55 Plymouth Road 56 Plymouth Road 58 Plymouth Road 59 Plymouth Road 60 Plymouth Road 64 Plymouth Road 66 Plymouth Road 67 Plymouth Road 68 Plymouth Road 69 Plymouth Road 70 Plymouth Road 71 Plymouth Road 73 Plymouth Road 74 Plymouth Road 75 Plymouth Road 76 Plymouth Road 77 Plymouth Road

78 Plymouth Road 79 Plymouth Road 80 Plymouth Road 81 Plymouth Road 82 Plymouth Road 83 Plymouth Road 84 Plymouth Road 85 Plymouth Road 86 Plymouth Road 87 Plymouth Road 89 Plymouth Road 90 Plymouth Road 92 Plymouth Road 93 Plymouth Road 94 Plymouth Road 98 Plymouth Road 100 Plymouth Road 101 Plymouth Road 103 Plymouth Road 104 Plymouth Road 105 Plymouth Road 108 Plymouth Road 110 Plymouth Road 112 Plymouth Road 118 Plymouth Road 1 Rectory Road 2 Rectory Road **3 Rectory Road** 4 Rectory Road 5 Rectory Road 2 Roseberry Place **3 Roseberry Place 4** Roseberry Place 10 Stanwell Road 30 Stanwell Road 32 Stanwell Road 34 Stanwell Road 35 Stanwell Road 37 Stanwell Road 38 Stanwell Road 39 Stanwell Road 40 Stanwell Road 41 Stanwell Road 42 Stanwell Road 43 Stanwell Road 44 Stanwell Road 45 Stanwell Road 46 Stanwell Road 50 Stanwell Road 51 Stanwell Road 53 Stanwell Road 58 Stanwell Road 59 Stanwell Road 60 Stanwell Road 61 Stanwell Road 62 Stanwell Road

63 Stanwell Road 64 Stanwell Road 65 Stanwell Road 66 Stanwell Road 67 Stanwell Road 68 Stanwell Road 69 Stanwell Road 71 Stanwell Road 72 Stanwell Road 73a Stanwell Road 74 Stanwell Road 76 Stanwell Road 78 Stanwell Road 80 Stanwell Road 82 Stanwell Road 84 Stanwell Road 88 Stanwell Road 90 Stanwell Road 92 Stanwell Road 94 Stanwell Road 96 Stanwell Road 98 Stanwell Road 100 Stanwell Road 102 Stanwell Road 104 Stanwell Road 108 Stanwell Road 110 Stanwell Road Cefn Bryn Cottage Tower Hill Oakland Mews Tower Hill Holly Cottage Tower Hill The Tower Tower Hill Oaklands Cottage Tower Hill 1 Victoria Avenue 2 Victoria Avenue 3 Victoria Avenue 4 Victoria Avenue 5 Victoria Avenue 10 Victoria Road 16 Victoria Road 17 Victoria Road 18 Victoria Road 21 Victoria Road 23 Victoria Road 26 Victoria Road 27 Victoria Road 28 Victoria Road 30 Victoria Road 31 Victoria Road 32 Victoria Road 33 Victoria Road 34 Victoria Road 35 Victoria Road 38 Victoria Road 42 Victoria Road 46 Victoria Road 48 Victoria Road

1 Victoria Square 1a Victoria Square 2 Victoria Square 3 Victoria Square 4 Victoria Square 5 Victoria Square 6 Victoria Square 7 Victoria Square 9 Victoria Square 10 Victoria Square 11 Victoria Square 14 Victoria Square 21 Victoria Square 22 Victoria Square 26 Victoria Square 27 Victoria Square 5 Westbourne Road 7 Westbourne Road 8 Westbourne Road 10 Westbourne Road 13 Westbourne Road 14 Westbourne Road 15 Westbourne Road 16 Westbourne Road 18 Westbourne Road 19 Westbourne Road 20 Westbourne Road 21 Westbourne Road 22 Westbourne Road 23 Westbourne Road 24 Westbourne Road 25 Westbourne Road 26 Westbourne Road 28 Westbourne Road 30 Westbourne Road 31 Westbourne Road 32 Westbourne Road 34 Westbourne Road 35 Westbourne Road 36 Westbourne Road 37 Westbourne Road 38 Westbourne Road 39 Westbourne Road 40 Westbourne Road 42 Westbourne Road 43 Westbourne Road 44 Westbourne Road 46 Westbourne Road 48 Westbourne Road 52 Westbourne Road 2 Windsor Terrace 5 Windsor Terrace 6 Windsor Terrace 7 Windsor Terrace 8 Windsor Terrace 9 Windsor Terrace

10 Windsor Terrace 11 Windsor Terrace 12 Windsor Terrace 13 Windsor Terrace 14 Windsor Terrace 15 Windsor Terrace 16 Windsor Terrace 17 Windsor Terrace 18 Windsor Terrace 19 Windsor Terrace 20 Windsor Terrace 21 Windsor Terrace 25 Windsor Terrace 26 Windsor Terrace 27 Windsor Terrace 28 Windsor Terrace 29 Windsor Terrace 31 Windsor Terrace 32 Windsor Terrace Ember Windsor Terrace Lane Conway Windsor Terrace Lane Nova Windsor Terrace Lane Dunkerry [Wentworth] Clive Crescent 8 Roseberry Place



Townscape Appraisal Maps

